Ancient Phalasarna





Fortification

Basins






Acropolis Fish Tank or Salt Basin July, 2008












Round Tower

Quarries

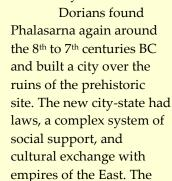
5: Fish Tank or Salt Bas





Phalasarna was first inhabited in the late Neolithic period, where the cape forms a natural stronghold. From this first early civilization, relatively little remains. In the early Bronze age there was a natural catastrophe, the area was abandoned, and people did not return for

over 2000 years.



strength of the local economy came on the one hand from skill in navigating the sea, which led Phalasarna eventually to become a naval power. On the other hand the Phalasarnians were famous as soldiers, and their skill in military arts created a demand for them as

mercenaries, and as advisors to military commands from Macedonia and Persia. In the 4th century BC, the citizens struck gold. Persian money aiming to stop the march of






Alexander the Great against the Persian empire allowed Phalasarnians to fortify the city. Ancient geographers took note of the artificial closed harbor, carved out of

a lagoon, and ringed around on all sides with quays, fortification walls, and towers. Phalasarna traded across the Mediterranean and had especially close relations with the Spartans and the Phoenicians. Indeed the engineering design of the harbor is Phoenician, while details of the architecture are Greek. The city minted its own silver and bronze coins. The citizens worshipped

goddess Dictynna at a temple atop the acropolis. Workshops produced ceramic vases that showed a mastery of Attic techniques, and local artists carved marble sculptures. Finally, Phalasarna was recognized for superiority at sea, and its military harbor gave it a place in the history of Hellenistic culture.



wars weakened Phalasarna, and dramatic earthquakes and sea-level changes damaged the buildings and infrastructure. By the late 2nd century BC, the new



buildings were unimpressive shadows of the earlier monuments. The citizens became pirates and stirred the anger of Rome. In 67 BC, Phalasarna was leveled by an invading Roman army determined to restore order to the Mediterranean sea lanes.



A few people must have survived the Roman onslaught, and a small community remained in Phalasarna until a new natural catastrophe. In 365 AD, one of the greatest earthquakes in recorded history raised Phalasarna 6.5 m out of the sea in a few seconds, making its once-famous harbor forever useless while what remained of the city was flooded by a tsunami, buried in mud, and lost for another 1500 years.

Venetians who conquered Crete in the 13th century could not even find where Phalasarna had been located. 19th century British traveler Pashley rediscovered it, and his compatriot Captain Spratt found the harbor 200 meters inland, but few believed him until excavations of the harbor began in 1986.

The harbor of Phalasarna was the reason for the city's existence. It was its source of wealth. It led to its recognition in history. And it was the source of its downfall and destruction. The final irony is that the cataclysmic earthquake that moved the harbor 200 meters inland ultimately preserved it. No later society

could bring ships to the same spot, and unlike almost every other harbor of the Classical or Hellenistic period, Phalasarna was never overbuilt. The excavations have only begun to uncover this once glorious city, and no one can guess how much remains to be learned in the future.

